
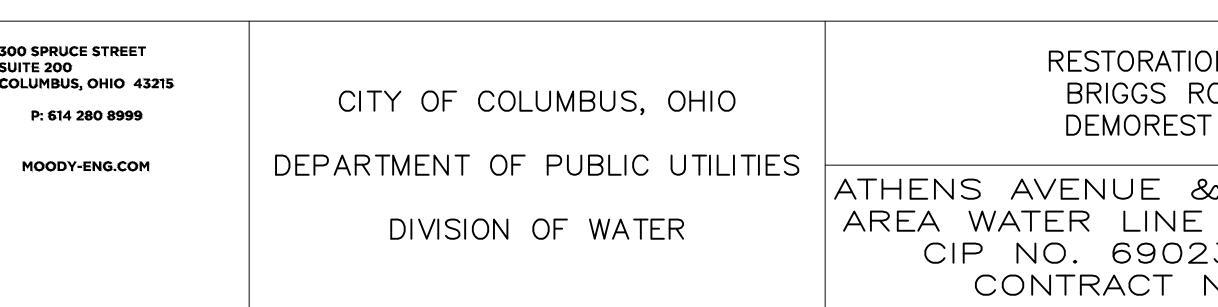


EASEMENT REFERENCE		REVISIONS			
COUNTY RECORDER	DATE RECORDED	NO.	DESCRIPTION	APPROVAL/DATE	



Yes, I would think they would want to show full width on these lans.

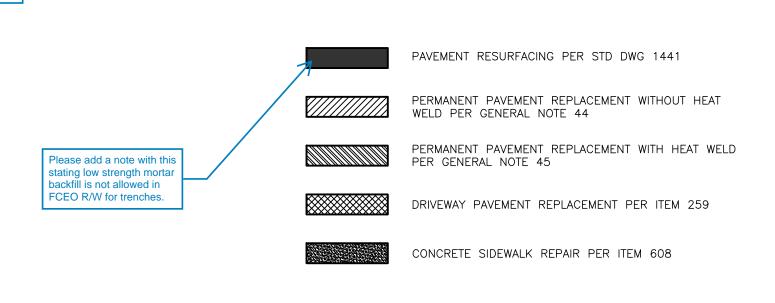


CODED NOTES:

- DRIVEWAYREPLACEMENTTYPEIIIA(ASPHALT)PERITEM259
- 2 DRIVEWAY REPLACEMENT TYPE IIIB (CONCRETE) PER ITEM 259
- Image: 3DRIVEWAY REPLACEMENT TYPE IIIC (GRAVEL)PER ITEM 259

NOTES:

- 1. REFER TO GENERAL NOTE 17 FOR DETAILS ON RESTORATION LIMITS.
- 2. ALL DAMAGED PAVEMENT MARKINGS SHALL BE REPLACED TO THEIR ORIGINAL CONDITION.
- 3. REFER TO GENERAL NOTE 26 FOR DETAILS REGARDING RESTORATION IN GRASS AREAS.
- 4. ANY EXISTING STORM INLETS IMPACTED BY THE NEW CONSTRUCTION WILL NEED THE APPROPRIATE INLET PROTECTION FOR SEDIMENT CONTROL.



		,
ON PLAN OAD & ROAD		23–099
CRUMSEY ROAD IMPROVEMENTS 36-100136 NO. 2267	SCALE 1"=40'	34 36