

#### Site Data Enlarged

SITE DATA						
SUBAREA	Α	В	С	D	Е	F
AREA (ACRES)	41.58	7.41	10.69	3.03	1.56	5.72
ZONING	M / CV19-023	M / CV19-023	M / CV19-023	M / CV19-023	M / CV19-023	M / CV19-023
ZONING (PENDING)	Z21-011/ CV21-016	Z21-011/ CV21-016	Z21-011/ CV21-016	Z21-011/ CV21-016	Z21-011/ CV21-016	Z21-011/ CV21-016
LAND USE	DETATCHED SINGLE FAMILY DWELLINGS *	MULTI-FAMILY *2	MULTI-FAMILY *2	COMMERCIAL: OFFICE, RETAIL, RESTAURANT	COMMUNITY CENTER, POOL	MULTI—FAMILY <sup>2</sup>
ZONING DISTRICT	R-3	AR-3	AR-3	CPD	AR-3	AR-3
HEIGHT DISTRICT	H-35	H-60	H-60	H-60	H-60	H-60
HEIGHT	< 35 FEET	45 FEET (TOWNHOUSES) 60 FEET (FLATS)	60 FEET	60 FEET	60 FEET	60 FEET
DWELLING UNITS 3	320	280	300	N/A	N/A	500
PARKING REQUIRED (MAXIMUM UNITS AND COMMERCIAL SQ. FT.)	2 SPACES/DWELLING UNIT 10,000 SF CLUBHOUSE 680 SPACES TOTAL	1.5 SPACES/DWELLING UNIT 420 SPACES TOTAL	1.5 SPACES/DWELLING UNIT 450 SPACES TOTAL	47,000 SF GENERAL OFFICE  10,000 SF RESTAURANT (MULTIPLE USES)  3,500 SF RESTAURANT PATIO  10,000 SF RETAIL/FITNESS  303 SPACES TOTAL	4,500 SF © 1 SPACE/500 SF=9 POOL 2,000 SF © 1 SPACE/50 SF=40	1.5 SPACES / DWELLING UNIT  7,500 SF CLUBHOUSE (ACCESSORY)  4,000 SF COMMERCIAL (RESTAURANT)  1,000 SF RESTAURANT/PATIO  811 SPACES TOTAL
PARKING PROVIDED *	728 SPACES (>2/DU)	412 SPACES (1.8/DU)	561 SPACES (1.8/DU)	54 SPACES + SHARED PARKING (SUBAREA C)	12 SPACES	600 SPACES
BUILDING SETBACK (FRONT) •	3' (MIN.)	3' (MIN.)	0'-3' (MIN.)	0' (MIN.)	0' (MIN.)	0' (MIN.)
PARKING SETBACK *	3' (MIN.)	3' (MIN.)	3' (MIN.)	3' (MIN.)	3' (MIN.)	3' (MIN.)
SIDE YARD	3' (MIN.) *	3' (MIN.) *'	3' (MIN.) **	N/A	N/A	N/A
REAR YARD	0' (MIN.) 1	0' (MIN.) 1	N/A	N/A	N/A	N/A
PERIMETER YARD	N/A	3'	3'	N/A	N/A	N/A
LOT COVERAGE 9	52%	< 50%	< 50%	N/A	62%	<50%
LANDSCAPING	ONE (1) TREE PER DWELLING UNIT *	ONE (1) TREE PER 10 DWELLING UNITS •	ONE (1) TREE PER 10 DWELLING UNITS •	ONE (1) INTERIOR PARKING LOT TREE PER 20 PARKING SPACES •	ONE (1) INTERIOR PARKING LOT TREE PER 20 PARKING SPACES •	ONE (1) TREE, PER 10 DWELLING UNIT

<sup>\* -</sup> DETACHED SINGLE FAMILY DWELLINGS (CONDOMINIUMS), NOT ON SEPARATE PARCELS OR PLATTED LOTS.

<sup>2 -</sup> FORM OF MULTI-FAMILY MAY BE TOWNHOUSE AND/OR FLATS.

<sup>3 —</sup> MAXIMUM NUMBER OF DWELLING UNITS.

<sup>\* -</sup> PARKING INCLUDES PARKING ON THE PRIVATE STREET/ALLEY PARCELS/EASEMENT WITHIN THE SUBAREA. PROPERTY LINES OF PRIVATE STREET PARCELS SHALL BE DISREGARDED FOR PURPOSES OF PARKING SPACES AND TOTAL PARKING SPACE COUNTS.

ALL ON-SITE STREETS AND ALLEYS ARE NON-DEDICATED PRIVATE STREETS/ALLEYS. FRONT SETBACK AND PARKING SETBACK IS MEASURED FROM THE PRIVATE STREET PARCEL/EASEMENT. OPEN PORCHES ARE PERMITTED IN THE MINIMUM BUILDING SETBACK.

<sup>\* —</sup> ALL DETACHED SINGLE FAMILY DWELLING CONDOMINIUMS SHALL HAVE A MINIMUM OF THREE (3) FEET, TOTAL, BETWEEN DWELLING UNITS.

<sup>7 —</sup> ATTACHED TOWNHOUSES SHALL HAVE ZERO (0) SIDE YARD ALONG PARTY WALLS. MINIMUM OF TEN (10) FEET BETWEEN BUILDINGS.

<sup>-</sup> TREE CALIPER, MINIMUM 2".

<sup>9-</sup> LOT COVERAGE IS CALCULATED BY SUBAREA, NOT INDIVIDUAL PARCELS.

STAFF REPORT DEVELOPMENT COMMISSION ZONING MEETING CITY OF COLUMBUS, OHIO MARCH 10, 2022

2. APPLICATION: Z21-011

**Location:** 2400 OLD DUBLIN RD. (43228), being 69.99± acres located on

the northeast side of Old Dublin Road, 1,600± feet north of Dublin Road (560-298028 and 8 others; West Scioto Area

Commission).

**Existing Zoning:** M, Manufacturing District.

**Request:** R-3, Residential, AR-3, Apartment Residential, and CPD,

Commercial Planned Development Districts (H-35 and H-60).

**Proposed Use:** Mixed-use development.

**Applicant(s):** Marble Cliff Canyon, LLC; c/o Dave Perry, Agent; David Perry

Company, Inc.; 411 East Town Street, 1st Floor; Columbus, OH 43215; and Ô@d|^• ÂÔæ{ ] ãæ æ} [, Atty.; Thrive Companies; 842

North Fourth Street, Suite 200; Columbus, OH 43215.

**Property Owner(s):** Marble Cliff Canyon, LLC; c/o Joseph M. Reidy, Atty.; Thrive

Companies; 842 North Fourth Street, Suite 200; Columbus, OH

43215.

Planner: Shannon Pine; 614-645-2208; spine@columbus.gov

#### **BACKGROUND**:

- The 69.99± acre site consists of nine parcels formerly used as part of a quarry operation in the M, Manufacturing District, and is subject to ORD #2277-2019 (CV19-023) which permits a mixed-use development (Quarry Trails) with 864 residential units (329 single-unit dwellings and 535 apartment units) and 80,500 square feet of commercial development which is currently under construction. The requested rezoning to the R-3, Residential District (Subarea A; 41.58 acres), AR-3, Apartment Residential District (Subareas B, C, and E; 19.66 acres), and CPD, Commercial Planned Development District (Subarea D; 3.03 acres) fulfills a condition of ORD #2277-2019 to zone the subject site to appropriate residential and commercial districts. A new subarea (Subarea F; 5.72) not subject to CV19-023 is included, proposing the AR-3, Apartment Residential District. The proposed project totals are 320 single-unit dwellings, 1,075 apartment units, and 80,500 square feet of mixed-commercial space.\*
- To the north, south, and west of the site is the future Quarry Trails Metro Park in the M, Manufacturing District, and further south is a 9.22± acre site pending zoning to the AR-1, Apartment Residential District (Z21-017). To the east is undeveloped land in the M, Manufacturing District, and further east is a single-unit residential subdivision in the PUD-4, Planned Unit Development District. To the west across Dublin Road is industrial development in the M, Manufacturing District.
- The site is located within the planning area of the *Trabue/Roberts Area Plan* (2011), which recommends "Quarry" for this location, but also states that, "Reuse of quarry should be restored in a manner that is compatible with the community and maximize recreational reuse potential where appropriate." This site also includes complete

adoption of the *Columbus Citywide Planning Policies* (C2P2) Design Guidelines (2018). The proposed development is adjacent to future parkland; therefore the uses are supported. Planning Division staff notes the overall site plan reflects pedestrian connectivity from the site to Trabue Road, adjacent parkland, and the development to the south subject to Z21-017/CV21-020, consistent with both Plans' design guidelines emphasizing connections to adjacent developments and parkland.

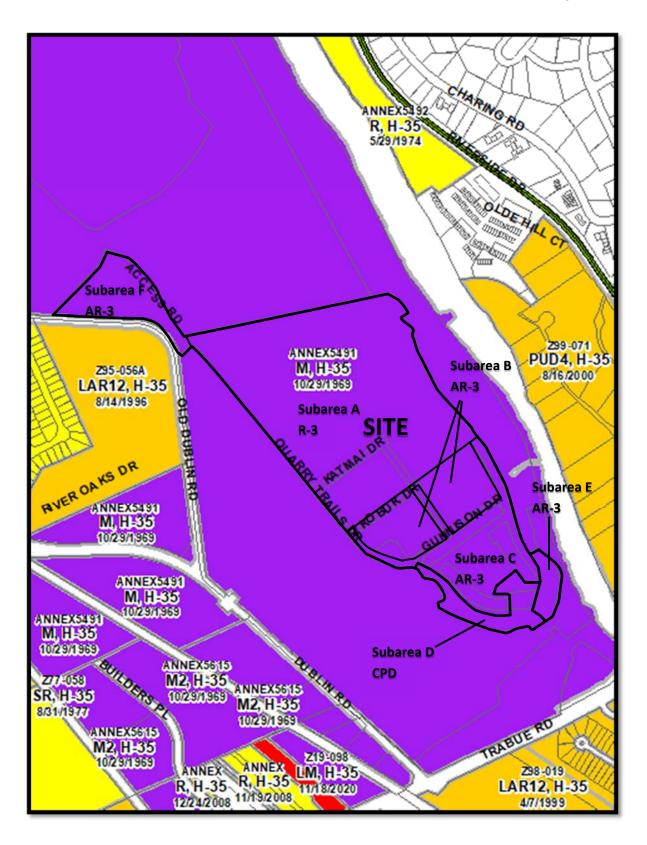
- Concurrent CV21-016 proposes variances to permit commercial parking in the AR-3 district in Subarea C along with standard variances addressing aisle, maneuvering, parking space size, parking lot trees, lot width, area, fronting, rear yard, and perimeter yard requirements. That request will be heard by City Council and will not be considered at this Development Commission meeting, but the following information is being provided:
  - Planning Division Staff has reviewed building elevations and site details for Subarea F and has determined they are consistent with the *Trabue/Roberts Area Plan*'s and C2P2 design recommendations.
- The proposed CPD district specifies C-4 Commercial District uses including 57,000 square feet of general office space, 15,000 square feet of eating/drinking establishment space, 3,500 square feet of patio space, and 5,000 square feet of retail space. The text also includes development standards addressing setbacks, access, parking lot screening, and shared parking. Modifications for reduced number of parking lot trees, for parking to be divided by parcel lines, a parking space reduction from 391 spaces to 54 spaces (subject to shared parking being provided in Subarea C), and for no loading spaces are included in the CPD text.
- o Traffic-related commitments as requested by the Division of Traffic Management have also been included in the CPD text. Staff notes that that this text will need to be updated prior to City Council consideration to incorporate the results of the discussions that are in progress to define appropriate developer responsibilities for this area of development resulting from the approved traffic impact study. It is currently anticipated that item 3.B.7 which was carried forward from CV19-023 will be replaced with updated language from the City of Upper Arlington and the Franklin County Engineer's Office; and that further language will be needed to address developer responsibility within the City of Columbus as determined by the results of the aforementioned discussions.
- The site is located within the boundaries of the West Scioto Area Commission, whose recommendation is for approval of the requested zoning districts and variances associated with concurrent CV21-016.
- At the time this report was finalized, outstanding items associated with the required Parkland Dedication Ordinance (PDO) Chapter 3318 for this application and Application #Z21-017 remain unresolved. Recreation and Parks Department is still in discussions with the applicant for fulfilling the PDO requirements. The Rezoning and Council Variance ordinances will not be submitted to City Council until the Recreation and Parks Department is satisfied with the resolution. Resolution will either be in the form of land donation, which could include an easement through the property for greenway and bikeway connectivity if the land is acceptable for that type of path; or a fee will be required in lieu of land donation if there is no acceptable land to be dedicated to the Columbus Recreation and Parks Department.

#### **CITY DEPARTMENTS' RECOMMENDATION:** Disapproval.\*\*

The requested R-3, Residential, AR-3, Apartment Residential, and CPD, Commercial Planned Development districts establish appropriate residential and commercial districts for the 320 single-unit dwellings, 1,075 apartment units, and 80,500 square feet of mixed-commercial space comprising the Quarry Trails development. The request is consistent with the land use recommendation of the *Trabue/Roberts Area Plan* that quarry reuse be compatible with the community and maximize recreational reuse, as the proposed development is adjacent to parkland, and is therefore supported. The CPD plan and site plan with CV21-016 also address the Plan and C2P2 design guidelines. Details regarding the Parkland Dedication Ordinance need to be resolved to the satisfaction of the Recreation and Parks Department. Therefore, the recommendation is for disapproval until these details are complete.

<sup>\*</sup>Totals adjusted after the Development Commission meeting.

<sup>\*\*</sup>Recreation and Parks Department details are finalized; City Departments' recommendation is approval.



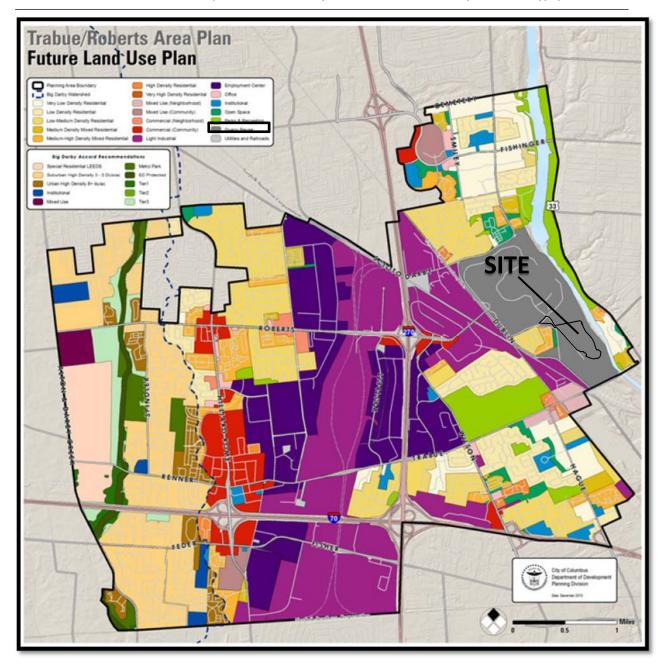
Z21-011 2400 Old Dublin Rd. Approximately 69.99 acres M to R-3, AR-3, and CPD

#### Trabue Roberts Area Plan (2011) – "Quarry/Quarry Reuse" Recommended

Quarry/Quarry Reuse

N/A

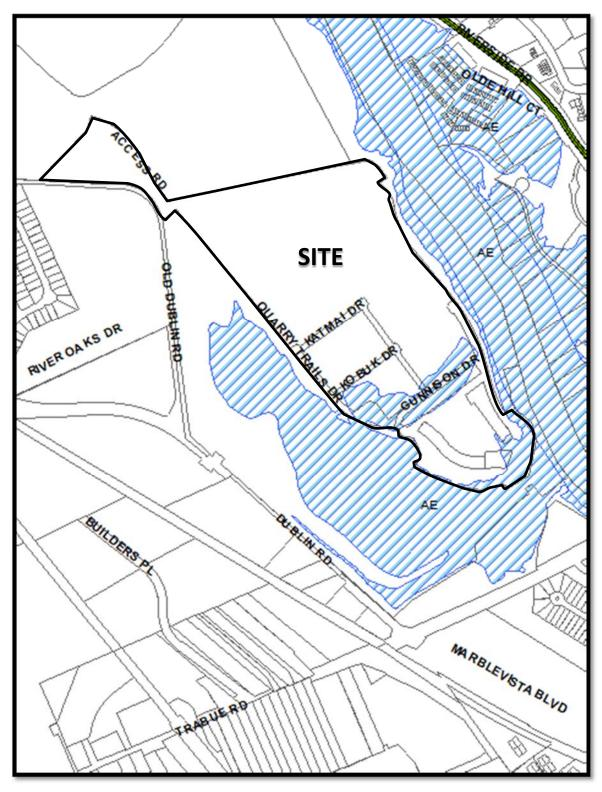
Quarries should be located in existing locations. Reuse of quarry should be restored in a manner that is compatible with the community and maximize recreational reuse potential where appropriate.



Z21-011 2400 Old Dublin Rd. Approximately 69.99 acres M to R-3, AR-3, and CPD



Z21-011 2400 Old Dublin Rd. Approximately 69.99 acres M to R-3, AR-3, and CPD



Z21-011 2400 Old Dublin Rd. Approximately 69.99 acres M to R-3, AR-3, and CPD



**Recommending Group Title** 

**Daytime Phone Number** 

### ORD #1942-2022; Z21-011; Page 14 of 16 **Standardized Recommendation Form**

111 N Front Street, Columbus, Ohio 43215 Phone: 614-645-4522 • ZoningInfo@columbus.gov • www.columbus.gov/bzs

### FOR USE BY: AREA COMMISSION / COMMUNITY GROUP / HISTORIC ARCHITECTURAL REVIEW (PLEASE PRINT)

Case Number	Z21-011				
Address	2400 Dublin Road				
Group Name	West Scioto Area Commission				
Meeting Date	April 15, 2021		_		
Specify Case Type	☐ Council Varian  Rezoning	/ Special Permit nce ance / Plan / Special Permit			
Recommendation (Check only one)	<ul><li>✓ Approval</li><li>☐ Disapproval</li></ul>				
LIST BASIS FOR RECO	MMENDATION:				
The WSAC met on April	15, 2021 and unar	nimously approved this applic	ation.		
Vote		7-0			
Signature of Authorize	d Representative	Kristen E. McKinley	Digitally signed by Kristen E. McKinley Date: 2021.04.19 12:17:38 -04'00'		

Please e-mail this form to the assigned planner within 48 hours of meeting day; OR FAX to Zoning at (614) 645-2463; OR MAIL to: Zoning, City of Columbus, Department of Building & Zoning Services, 111 N Front Street, Columbus, Ohio 43215.

614-404-9220

West Scioto Area Commission

## THE CITY OF COLUMBUS

### **Rezoning Application**

DEPARTMENT OF BUILDING AND ZONING SERVICES

111 N Front Street, Columbus, Ohio 43215 Phone: 614-645-4522 • ZoningInfo@columbus.gov • www.columbus.gov/bzs

AND ZONING SERVICES				
PROJECT DISCLOSURE STATEMENT	APPLICATION #: Z21 - 011			
Parties having a 5% or more interest in the project that is the subject	et of this application. PAGE 1 of 2			
THIS PAGE MUST BE FILLED OUT COMPLETELY AND N	OTARIZED. Do not indicate 'NONE' in the space provided.			
STATE OF OHIO COUNTY OF FRANKLIN				
Being first duly cautioned and sworn (NAME) Charles Cam	pisano, Attorney			
	th 4th Street, Suite 200, Columbus, OH 43215			
deposes and states that (he/she) is the APPLICANT, ACENT, OR ${ t D}$	ULY AUTHORIZED ATTORNEY FOR SAME and the following is			
a list of all persons, other partnerships, corporations or entities hav	ing a $5\%$ or more interest in the project which is the subject of this			
application in the following format:				
Bus Nu	me of Business or individual (including contact name and number) siness or individual's address; City, State, Zip Code mber of Columbus-based employees mited to 3 lines per box)			
1.	2.			
Marble Cliff Canyon, LLC; 842 N. 4th St, Ste 200,	Thrive Companies; 842 N. 4th St, Ste 200, Columbus			
Columbus, OH 43215; # Cols-based emps: Zero (0)	OH 43215; # Columbus-based Employees: 49			
Contact: Charles Campisano, (614) 496-8275	Contact: Charles Campisano, (614) 496-8275			
3.	4.			
QT TH & Flats I, LLC; 842 N. 4th St, Ste 200,	QT Apartments I, LLC; 842 N. 4th St, Ste 200,			
Columbus, OH 43215; # Cols-based emps: Zero (0)	Columbus, OH 43215; # Cols-based emps: Zero (0)			
Contact: Charles Campisano, (614) 496-8275	ontact: Charles Campisano, (614) 496-8275			
Check here if listing additional parties on a separate page.				
	·c.			
GIGNATURE OF AFFIANT				
tworn to before me and signed in my presence thisday	of June in the year 2022.			
Deub M Deun agai	Notary Seal Here			
SIGNATURE OF NOTARY PUBLIC	My Commission Leah M. Flanagan Notary Public, State of Ohio My Commission Expires 10-05-26			

This Project Disclosure Statement expires  $\sin\left(6\right)$  months after date of notarization.

pbb 1/22

# THE CITY OF COLUMBUS ANDREW J. GINTHER, MAYOR

### **Rezoning Application**

DEPARTMENT OF BUILDING AND ZONING SERVICES

111 N Front Street, Columbus, Ohio 43215

Phone: 614-645-4522 \* ZoningInfo@columbus.gov \* www.columbus.gov/bzs

PROJECT DISCLOSURE STATEMENT		APPLICATION #:_	Z21 - 011
Parties having a 5% or more interest in the project that is the subjec		_	PAGE 2 of 2
THIS PAGE MUST BE FILLED OUT COMPLETELY AND NO		licate 'NONE' in th	e space provided.
		•	- <del>-</del> ,
STATE OF OHIO COUNTY OF FRANKLIN			
	•		•
of (COMPLETE ADDRESS) Thrive Companies, 842 Nor	pisano, Attorney th 4th Street Suite 2	00 Columbus (	OH 43215
deposes and states that ( <u>he</u> /she) is the <del>APPLICANT, AGENT, OR</del> <u>DI</u>	JLY AUTHORIZED AT	TORNEY FOR SAM	E and the following is
a list of all persons, other partnerships, corporations or entities havi	ng a 5% or more interes	t in the project whic	ch is the subject of this
application in the following format:			_
Nan	ne of Business or individ	ual (including conta	act name and number)
Busi	ness or individual's add	ress; City, State, Zip	•
	nber of Columbus-based	employees	•
(Litt	nited to 3 lines per box)		
1.	2,		
QT Office I, LLC; 842 N 4th St, Ste 200, Columbus,  Marble Cliff Community Auth; 842 N 4			
OH 43215; # Columbus-based employees: Zero (0)	Columbus, OH 43	•	
Contact: Charles Campisano, (614) 496-8275	Contact: Charles	•	• •
3.	4.		
QT Homes I, LLC; 842 N. 4th St, Ste 200, Columbus,			
OH 43215; # Columbus-based employees: Zero (0)			
Contact: Charles Campisano, (614) 496-8275			
Check here if listing additional parties on a separate page.		•	
IGNATURE OF AFFIANT	anna de la companya d		
	1		
worn to before me and signed in my presence thisday o	of June	in the year Al	127
July m Dun	10/5/20	)	Notary Seal Here
IGNATURE OF NOTARY PUBLIC	My Commission Expire		
			Leah M. Flanag Notary Public, State of
			My Commission Expires 1
		N. SERREDING.	

This Project Disclosure Statement expires six (6) months after date of notarization.

Page 5 of 10

pbb 1/22