

STAFF REPORT DEVELOPMENT COMMISSION ZONING MEETING CITY OF COLUMBUS, OHIO APRIL 10, 2014

3. APPLICATION: Z14-004 (14335-00000-00056)

Location: 700 CHILDRENS DRIVE (43205), being 65.0± acres

generally bounded by Interstate 70 and Mooberry Street to the north, to the first alley east of and parallel with Eighteenth Street to the east, to Livingston Avenue, Jackson Street, and Denton Alley to the south, and to South Grant Avenue and Parsons Avenue to the west, excluding all of Livingston Park (010-082628 plus multiple parcel numbers; not all-inclusive; Livingston Avenue and Columbus South Side Area Commissions).

**Existing Zoning:** I, Institutional and CPD, Commercial Planned

Development Districts.

**Request:** CPD, Commercial Planned Development District.

**Proposed Use:** Hospital and related uses.

**Applicant(s):** Nationwide Children's Hospital; c/o Jill S. Tangeman,

Atty.; 52 East Gay Street; Columbus, OH 43216.

**Property Owner(s):** The Applicant.

Planner: Shannon Pine, 645-2208, spine@columbus.gov

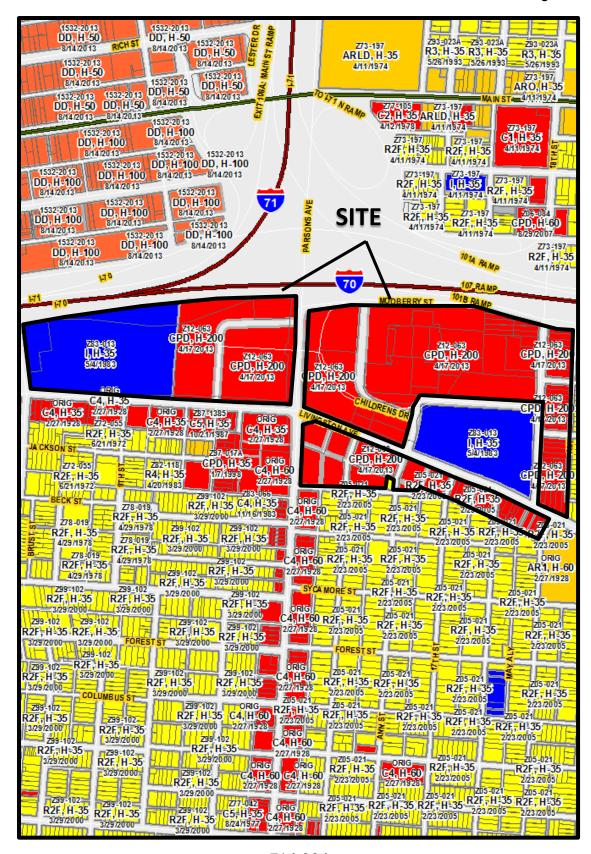
#### **BACKGROUND**:

- The site is developed with a hospital complex, zoned CPD, Commercial Planned Development District, and athletic facilities for the Africentric School, zoned I, Institutional District. The applicant requests the CPD, Commercial Planned Development District, to amend the existing zoning for Nationwide Children's Hospital and to add 5 parcels (11.3 acres) into the overall CPD District. A small portion of the site located at the southeast corner of Parsons and Livingston Avenues is designated within the Urban Commercial Overlay (UCO).
- To the north of the 11.3 acre addition is Interstate 70/71. To the east is hospital-related development in the CPD, Commercial Planned Development District. To the south across Livingston Avenue is mixed commercial and residential development in the C-4, Commercial District. To the west across Grant Street is a school in the I, Institutional District.
- o The site lies within the boundaries of the *Near Southside Plan* (2011) which recommends a cac a shape a s
- The proposed CPD text would maintain the current permitted uses and development standards of the existing CPD District while creating a new CPD

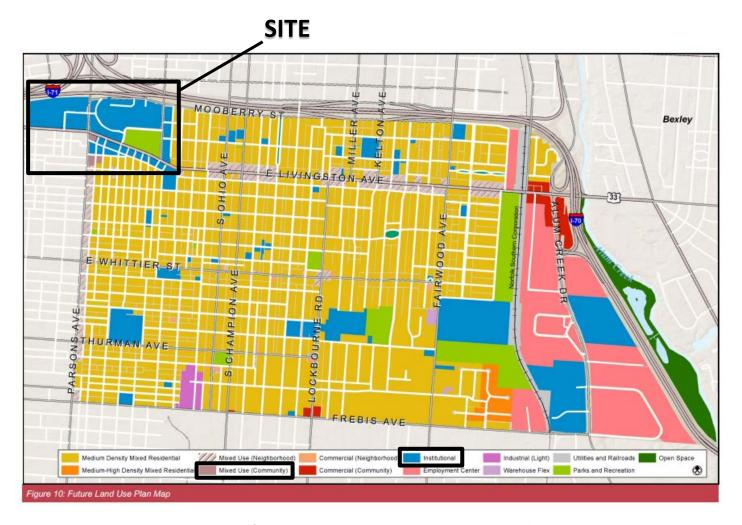
- district boundary. The CPD text also includes variances to building lines, vision clearance, landscaping, parking and loading related reductions, and UCO requirements.
- The site lies within the boundaries of both the Livingston Avenue and Columbus South Side Area Commissions. The recommendations had not been received at the time this report was prepared.
- The Columbus Thoroughfare Plan identifies East Livingston Avenue as a 4-2D arterial requiring a minimum of 60 feet of right-of-way from centerline, and Parsons and Grant Avenues as 4-2 arterials requiring a minimum of 50 feet of right-of-way from centerline.

## **CITY DEPARTMENTS' RECOMMENDATION:** Approval.

The proposed modification to the current CPD District will allow for orderly expansion of the hospital and associated facilities, is consistent with the development and zoning patterns of the area, and proposes no changes of substance to the CPD plan and text. The proposal also remains consistent with the land use recommendations of the *Near Southside Plan* (2011).

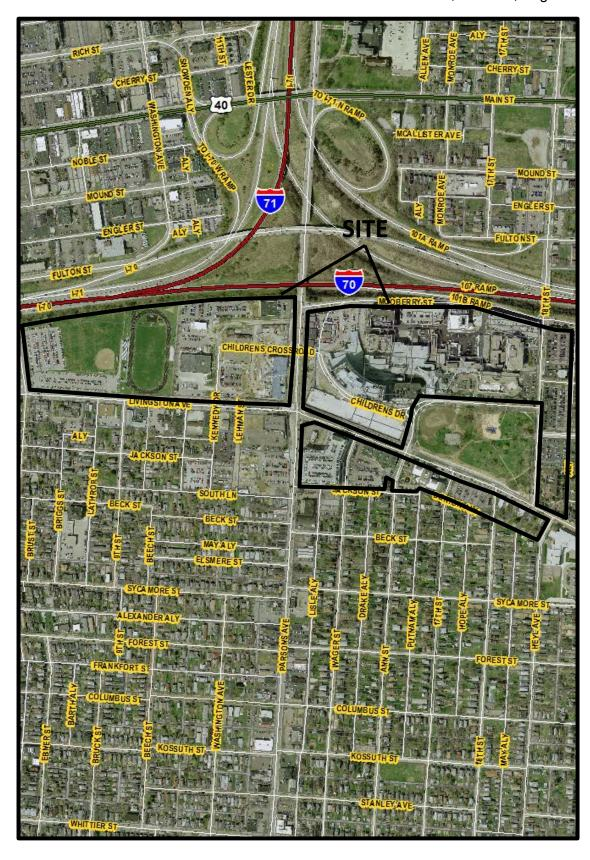


Z14-004 700 Childrens Drive Approximately 65 acres Request: I, and CPD to CPD



Near Southside Area Plan (2011)
Recommended Land Use

Z14-004 700 Childrens Drive Approximately 65 acres Request: I, and CPD to CPD



Z14-004 700 Childrens Drive Approximately 65 acres Request: I, and CPD to CPD

#### Pine, Shannon L.

From: Brian Scarpino [mailto:brianscarpino@gmail.com]

**Sent:** Monday, April 14, 2014 5:11 PM **To:** Mingo, Angela; Pine, Shannon L.

**Cc:** Silsdorf, Rachel M.; Tangeman, Jill S.; Terry Elliott; Clarence Wick **Subject:** Nationwide Children zoning request with Livingston commission

Yes, I am writing to confirm this zoning request did pass as described.

Brian Scarpino

Chair, Livingston Avenue Area Commission

On Apr 14, 2014 3:32 PM, "Mingo, Angela" < Angela.Mingo@nationwidechildrens.org> wrote:

Brian,

Thank you for your response. We appreciate you taking the time to connect with us on this most important matter. On February 18<sup>th</sup>, Jill Tangeman and I presented to the Livingston Avenue Area Commission on Nationwide Children's application requesting a CPD zoning for the portion of the Africentric School site (East of Grant Street) owned by the Hospital. The Commission voted in support of the zoning application.

As a next step, the city is requesting your Commission's recommendation be sent to the following contact:

Shannon Pine

**Zoning Planner** 

City of Columbus

Department of Building & Zoning Services

Zoning/Council Activities Section

757 Carolyn Avenue Columbus, OH 43224 **Direct:** <u>614.645.2208</u> **Fax:** <u>614.645.2463</u>

E-mail: spine@columbus.gov

Please note that the request by the Hospital was for support for CPD zoning of the site. The location includes a surface parking lot. However, the request was not to seek support of parking but rather the CPD zoning. Let me know if you have any additional questions.

Thanks,

Angela

## Pine, Shannon L.

From: Curtis Davis <cdavis@team-icsc.com>

**Sent:** Friday, April 04, 2014 2:07 PM

**To:** Pine, Shannon L.

**Cc:** Mingo, Angela; binkycmh@hotmail.com; jstangeman@vorys.com

**Subject:** Approval of Master Plan for Children's Hospital

## Shannon,

I was asked to send you a email confirming that both the Civic and South Side Area Commission approved the Children's Hospital Master Plan at our February Meeting, if you have any other questions, please let me know.

#### Thanks

--

Curtis Davis
Information and Communication Services, LLC
605 North High Street
Suite 147
Columbus, Ohio 43215
614-285-4901 x1100

Live, Love, Laugh & Learn

PLEASE NOTE: incomplete information will result in the rejection of this submittal. Applications must be submitted by appointment. Call 614-645-4522 to schedule. Please make all checks payable to the Columbus City Treasurer



# REZONING APPLICATION

City of Columbus, Ohio Department of Building & Zoning Services
757 Carolyn Avenue, Columbus, Ohio 43224 Phone: 614-645-7433 www.columbus.gov

## PROJECT DISCLOSURE STATEMENT

Parties having a 5% or more interest in the project that is the subject of this application.

THIS PAGE MUST BE FILLED OUT COMPLETELY AND NOTARIZED. Do not indicate 'NONE' in the space provided.

APPLICATION # 7/4-004

STATE OF OHIO COUNTY OF FRANKLIN

Being first duly cautioned and sworn (NAME) <u>Jill Tangeman, Esq.</u> of (COMPLETE ADDRESS) 52 East Gay Street, Columbus, OH 43215

deposes and states that (he/she) is the APPLICANT, AGENT or DULY AUTHORIZED ATTORNEY FOR SAME and the following is a list of all persons, other partnerships, corporations or entities having a 5% or more interest in the project which is the subject of this application in the following format:

Name of business or individual Business or individual's address Address of corporate headquarters City, Sate, Zip Number of Columbus based employees Contact name and number

> My Commission Expires 10-16-2017

1 ·	2.		
Nationwide Children's Hospital 700 Children's Drive Columbus, Ohio 43205 c/o Jill Tangeman, Esq. #464-5608			
3.	4.		·
	•		
Check here if listing additional parties on a separa	ate page.		
SIGNATURE OF AFFIANT WAS AFFIANT	ach 1		
Subscribed to me in my presence and before me thi	is Way of January	, in the year_2014	_•
SIGNATURE OF NOTARY PUBLIC / / ) Le li	lle L. Varnate	<u>,                                     </u>	
My Commission Expires:	, , , , , , , , , , , , , , , , ,	, and the state of	
This Project Disclosure Statement expires six mor	nths after date of notarization.	A STATE OF THE PARTY OF THE PAR	MICHELLE L. PARMENTER
Notary Seal Here			Notary Public, State of Ohio

PLEASE NOTE: incomplete information will result in the rejection of this submittal. Applications must be submitted by appointment. Call 614-645-4522 to schedule. Please make all checks payable to the Columbus City Treasurer