

TOTAL ACRES +/- 16.75 ACRES TOTAL UNITS 990 (1.62/UNIT MIN.)

CONCEPT PLAN

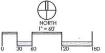
Z17-008 Final Received 7/5/2017



Faris Planning & Design



217-008 Final Received 7/5/2017





6

Garage Illustrations

217-008 Final Received 7/5/2017

July 5 Jahr - ethorney

STAFF REPORT DEVELOPMENT COMMISSION ZONING MEETING CITY OF COLUMBUS, OHIO JUNE 8, 2017

6. APPLICATION: Z17-008

Location: 7000 BENT TREE BOULEVARD (43235), being 16.75±

acres located at the southeast corner of Bent Tree Boulevard and Sawmill Place Boulevard (590-208808;

Far Northwest Coalition).

Existing Zoning: CPD, Commercial Planned Development District. **Request:** L-AR-2, Limited Apartment Residential District.

Proposed Use: Multi-unit residential development.

Applicant(s): Preferred Living; c/o David Hodge, Atty.; Underhill &

Hodge LLC; 8000 Walton Parkway, Suite 260;

Columbus, OH 43215.

Property Owner(s): Andersons; P.O. Box 119; Maumee, OH 43537. **Planner:** Shannon Pine, 645-2208, spine@columbus.gov

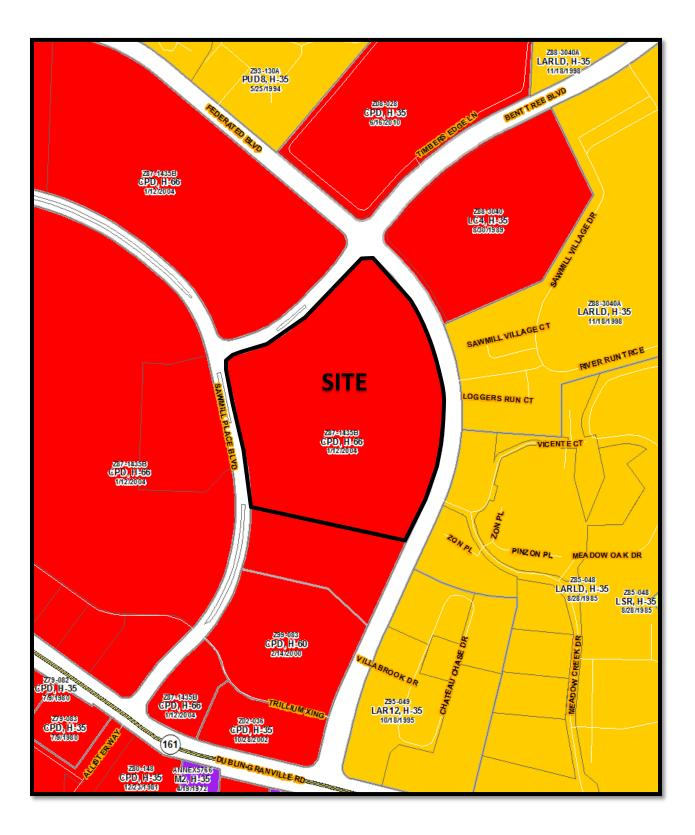
BACKGROUND:

- The 16.75± acre site is zoned in the CPD, Commercial Planned Development District and is developed with a recently closed grocery/general store. The requested L-AR-2, Limited Apartment Residential District will allow redevelopment of the site with a maximum of 614 apartment units (36.66 units/acre).
- To the north across Bent Tree Boulevard are undeveloped land and an elderly housing/assisted living facility in the CPD, Commercial Planned Development District. To the east across Federated Boulevard are a church in the L-C-4, Limited Commercial District, and a multi-unit residential development in the L-ARLD, Limited Apartment Residential District. To the south and west are an elderly housing/assisted living facility and a shopping center in the CPD, Commercial Planned Development District.
- The site is within the planning area of the Northwest Plan (2016), which recommends "Mixed Use 2," a designation that includes commercial and high-density residential uses.
- The site lies within the boundaries of the Far Northwest Coalition whose recommendation is for approval with conditions being addressed.
- The limitation text includes provisions for setbacks, access, perimeter landscaping, and lighting controls. The text also commits to a site plan and a landscaping / open space plan.
- Concurrent CV17-020 has been requested to reduce setbacks and perimeter yard requirements. That request will be heard by City Council and will not be considered at this Development Commission meeting.

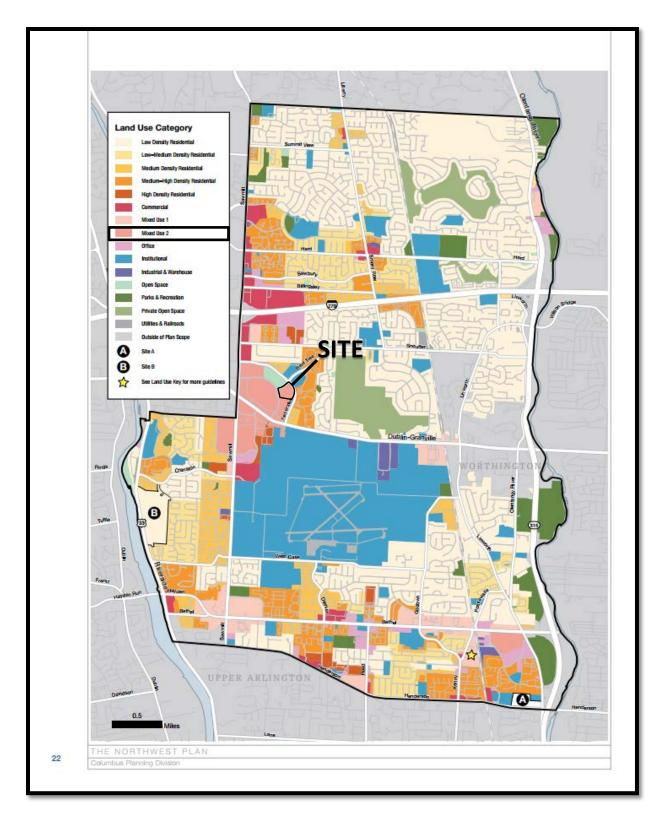
 The Columbus Thoroughfare Plan identifies Bent Tree Boulevard as 4-2 arterial, requiring a minimum of 50 feet of right-of-way from centerline, and Federated Boulevard as a 4-2D arterial, requiring a minimum of 60 feet of right-of-way from centerline.

CITY DEPARTMENTS' RECOMMENDATION: Approval.

The requested L-AR-2, Limited Apartment Residential District will allow a multi-unit residential development with a maximum of 614 units with appropriate development standards. The request is compatible with the surrounding development and zoning patterns of the area, and is consistent with the land use recommendations of the *Northwest Plan*.



7000 Bent Tree Boulevard
Approximately 16.7) acres
CPD to L-AR-2



7000 Bent Tree Boulevard Approximately 16.7) acres CPD to L-AR-2

Classification	Density Guideline	Map Color	General Description, including examples of supportable uses
Low Density Residential	Less than 4 du/acre		Predominantly single-family development, Refer to the Land Use Policies and Design Guidelines for additional standards regarding new development or redevelopment of low density residential sites.
Low-Medium Density Residential	4-6 du/acre		Predominantly single-family development, with limited amounts of multifamily.
Medium Density Residential	6-10 du/acre		Residential development including both smaller lot single-family and smaller scale multifamily development.
Medium-High Density Residential	10-16 du/acre		A variety of dwelling types, including smaller lot single-family, doubles, townhouses and multifamily development.
High Density Residential	16-24 du/acre		Multi-story, multifamily housing.
Commercial			Retail, office, or institutional uses. Fuel service stations are supported in this classification.
Mixed Use 1			Commercial classification with residential uses supported. Development may include a mix of uses on one site (for example, residential units located either above and/or next to the commercial uses), or it may include only one use per site. The designation does not require a mix of uses, but instead promotes mixed use development where it is a viable development scenario.
	Less than 24 du/acre		For the area designated Mixed Use 1 located on the east side of Kenny Road between Weybridge Road and Bethel Road, the existing Manufacturing uses (M) are recognized and supported. Expansion of a manufacturing use in this area should be supported provided it is consistent with the Industrial and Warehouse classification policies and Commercial Design Guidelines. Additional retail development is not supported in this area.
Mixed Use 2	Less than 45 du/acre		Commercial classification with residential uses supported. Development may include a mix of uses on one site (for example, residential units located either above and/or next to the commercial uses), or it may include only one use per site. The designation does not require a mix of uses, but instead promotes mixed use development where it is a viable development scenario.
Office			Office uses.
Institutional			Schools, government property, and places of worship. The Plan recommends institutional land use for existing institutional sites, however, it is recognized that institutional sites may be subject to redevelopment. Refer to the Land Use Policies and Design Guidelines for additional standards regarding the redevelopment institutional sites.
Industrial and Warehouse			Industrial, manufacturing, and warehouse uses.
Open Space			Open space refers to natural areas that do not provide recreational facilities. This includes areas with development restrictions, such as cemeteries, regulated floodway, and conservation holdings.
Parks and Recreation			Publicly owned parks and recreation facilities.
Private Open Space			Golf courses, private sports fields, open space within a development owned by an HOA, or dedicated open space within developments. Refer to the Land Use Policies and Design Guidelines for additional standards regarding the development of private open space.
Site A: Northwest Corner of Henderson and Olentangy River roads		A	Office, institutional, medical, and/or multifamily would be appropriate land uses for this 20 acre site. Proposals should follow the Residential and/or Commercial Design Guidelines, as appropriate.
Site B: Properties on Riverside Drive in Perry Township		В	The Plan supports the existing residential uses at this location, which are currently in Perry Township. In the case that parcels in this area are annexed, office and residential uses would be appropriate. Refer to the Land Use Policies and Design Guidelines for additional standards regarding the redevelopment of low density residential sites including text on buffering and open space.

Note: Density (gross) is typically measured in terms of dwelling units per acre. The calculation includes the area of the entire site including internal roads and vehicular circulation. Density calculations allow for clustering of units on a smaller portion of the developable site to accommodate natural resource preservation and larger open space designations.

▲ Table 3.1

Recommended Land Use Classification Table

◀ Figure 3.1

Recommended Land Use Map of the planning area



Z17-008
7000 Bent Tree Boulevard
Approximately 16.7) acres
CPD to L-AR-2

ORD # 1932-2017; Z17-008; Page 10 of 12



DEPARTMENT OF BUILDING

STANDARDIZED RECOMMENDATION FORM

Department of Building & Zoning Services

Scott Messer, Director

757 Carolyn Avenue, Columbus, Ohio 43224-3218

Phone: 614-645-7433 www.columbus.gov

FOR USE BY: AREA COMMISSION / COMMUNITY GROUP / HISTORIC ARCHITECTURAL REVIEW

Case Number:	717-008
Address:	7000 Bet Tree Boulevard
Group Name:	Far Northwest Coalition
Meeting Date:	4 26 17
Specify Case Type:	BZA Variance / Special Permit Council Variance Rezoning Graphics Variance / Plan / Special Permit
Recommendation: (Check only one)	Approval Disapproval
NOTES: As po	exerted. See notes on CU17-020.
Vote:	In favor
Signature of Authorized Repu	For Northwest Coalition
	RECOMMENDING GROUP TITLE 614-738-5211
	DAYTIME PHONE NUMBER

Please e-mail this form to the assigned planner within 48 hours of your meeting day; or FAX to Zoning at 614-645-2463; or MAIL to: Assigned Planner, City of Columbus, Department of Building & Zoning Services, 757 Carolyn Avenue, Columbus, OH 43224.

Pine, Shannon L.

From: John Murley <jmurley@columbus.rr.com>

Sent: Thursday, May 11, 2017 10:59 PM

To: Pine, Shannon L. Cc: 'David Hodge'

Subject: Far Northwest Coalition - Re: CV17-020 and Z17-008

The Far Northwest Coalition approved both requests. I have attached the Standardized Recommendation Form for both zonings. We did have the following comments (hand-written on the CV17-020 attachment so I am typing them here to ensure readability):

- 1. Request improved architecture for street facing garages to be consistent with the development.
- 2. Suggest right-in/right-out ingress/egress from Bent Tree Boulevard.
- 3. Suggest increasing width of perimeter path to allow bikes to meet.
- 4. Ensure setback allows visibility for vehicles entering and leaving.

Please contact me via this email or via phone at 614-738-9211 if you have any questions or concerns.

Thanks, John Murley President, FNWC

From: David Hodge [mailto:david@uhlawfirm.com]

Sent: Wednesday, May 03, 2017 4:44 PM

To: jmurley@columbus.rr.com

Cc: Jared Smith

Subject: The Andersons

Hi John-

Checking w/ you on whether or not you've had the chance to send in the Far Northwest recommendations for the Council Variance and Rezoning for the redevelopment of The Andersons property? If not, we are working with Shannon Pine (spine@columbus.gov) and they can be sent to her.

Please let me know.

Thanks!

David Hodge Underhill & Hodge LLC (614) 306-4649 mobile david@uhlawfirm.com Sent by Iphone Please excuse typos



DEPARTMENT OF BUILDING AND ZONING SERVICES

REZONING APPLICATION

Department of Building & Zoning Services

Scott Messer, Director 757 Carolyn Avenue, Columbus, Ohio 43224-3218 Phone: 614-645-7433 www.columbus.gov

PROJECT DISCLOSURE STATEMENT

Parties having a 5% or more interest in the project that is the subject of this application.	
THIS PAGE MUST BE FILLED OUT COMPLETELY AND NOTARIZED. Do not indicate 'NONE' in the space prov	vided

THIS PAGE MUST BE FILLED OUT COMPLETELY AND NOTARIZED. Do not indicate 'NONE' in the space provided.				
	APPLICATION# Z17-008			
STATE OF OHIO COUNTY OF FRANKLIN				
Being first duly cautioned and sworn (NAME) David Hodge of (COMPLETE ADDRESS) Underhill & Hodge LLC, 8000 Walton Parkway, Suite 260, New Albany, Ohio 43054 deposes and states that (he/she) is the APPLICANT, AGENT or DULY AUTHORIZED ATTORNEY FOR SAME and the following is a list of all persons, other partnerships, corporations or entities having a 5% or more interest in the project which is the subject of this application in the following format:				
	Name of business or individual Business or individual's address Address of corporate headquarters City, State, Zip Number of Columbus based employees Contact name and number			
1. Andersons P.O. Box 119 Maumee, Ohio 43537	2. Preferred Living 750 Communications Parkway Columbus, Ohio 43214			
3.	4.			
Check here if listing additional parties on a separate page.				
SIGNATURE OF AFFIANT Subscribed to me in my presence and before me this 25	day of March, in the year 2017			
SIGNATURE OF NOTARY PUBLIC				
My Commission Expires:				
Notary Seal Here Notary Public, State of Ottlo				

FLOTE: incomplete information will result in the rejection of this submittal. Applications must be submitted by appointment. Call 614-645-4522 to schedule. Please make all checks payable to the Columbus City Treasurer

My Commission Expires January 11, 2021