CONCEPT PLAN

SUNBURY ROAD

PREPARED FOR METRO DEVELOPMENT

SMETTIZZIS

(1) h/21 manger 10)



ORD # 0041-2018; Z18-051; Page 1 of 11

SUNBURY SERVICE ROAD

SUNBURY ROAD

-			
-			
•			
•			
•			
•			
	•		

T SORT

Faris Planning & Design

2

PROPOSED 2 1/2" CAL.— SHADE TREES

SUNBURY ROAD
PREPARED FOR METRO DEVELOPMENT

ONE HYDRING **BUFFER PLAN**











PROPOSED 5'
HEIGHT MOUND

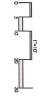
PROPOSED 6' HGT, WOOD FENCE

•

PROPOSED SPRUCE @ 6' HEIGHT

PROPOSED
SHADE TREES AT
2 1/2" CAL

SECTION Praid



PROPOSED GARAGE

PROPOSED 3 STORY BUILDING

Faris Planning & Design

LAND PLANNING 243 N. Sin Street D [614] 487-1944

2

S

2


Appendix 1


Division of Traffic Management
Pedestrian Connectivity Suggested Alternatives
11/06/2018



CONCEPT PLAN









STAFF REPORT DEVELOPMENT COMMISSION ZONING MEETING CITY OF COLUMBUS, OHIO NOVEMBER 8, 2018

5. APPLICATION: Z18-051

Location: 5850 SUNBURY ROAD (43230), being 6.3± acres located on

the east side of Sunbury Road, 1,000± feet south of State Route 161 (110-000886 & 110-000698; Northland Community Council).

Existing Zoning: R, Rural District (Pending Annexation).

Request: L-ARLD, Limited Apartment Residential District.

Proposed Use: Multi-unit residential development.

Applicant(s): Metro Development LLC; c/o Jill S. Tangeman, Atty.; 52 East

Gay Street; Columbus, OH 43215.

Property Owner(s): Lisa Pickens Silva; 5850 Sunbury Road; Columbus, OH 43230.

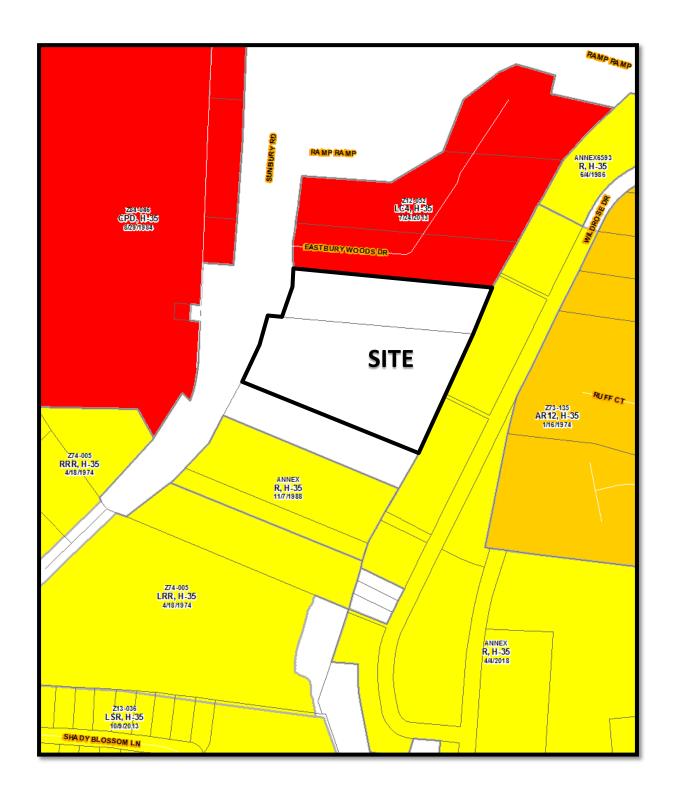
Planner: Michael Maret; 614-645-2749; mjmaret@columbus.gov

BACKGROUND:

- The 6.3± acre site consists of two parcels, both of which are developed with single-unit dwellings pending annexation into the R, Rural District. The applicant proposes to develop the site with a multi-unit residential development in the L-ARLD, Limited Apartment Residential District.
- The site is bordered to the north by an extended stay hotel in the L-C-4, Limited Commercial District. To the south are single unit dwellings in various residential districts in the City of Columbus and Blendon Township. To the east is Big Walnut Creek. To the west is undeveloped land in the CPD, Commercial Planned Development District.
- Concurrent CV18-067 has been filed to reduce the perimeter yard setback along the north property line. That request will be heard by City Council and will not be considered at this Development Commission meeting.
- o The site is located within the *Northland Plan Volume II* (2002) "Blendon District" which recommends infill development that is compatible with surrounding land uses.
- The site is located within the boundaries of the Northland Community Council, whose recommendation is for approval of the requested district (13-3).
- The limitation text includes commitments to setbacks, bicycle parking, buffering and screening, building materials, lighting, and a site plan.
- The Columbus Thoroughfare Plan identifies Sunbury Road as a 4-2 arterial requiring a minimum of 50 feet of right-of-way from centerline.

CITY DEPARTMENTS' RECOMMENDATION: Approval.

The requested L-ARLD, Limited Apartment Residential District will permit a multi-unit residential development with 84 units on the site. The proposal is consistent with the land use recommendations of the *Northland Plan Volume II* as comparable higher intensity development is occurring on both sides of Big Walnut Creek due to past expansion of State Route 161. The applicant is also providing a substantial buffer to the south and open space / natural areas along the creek.

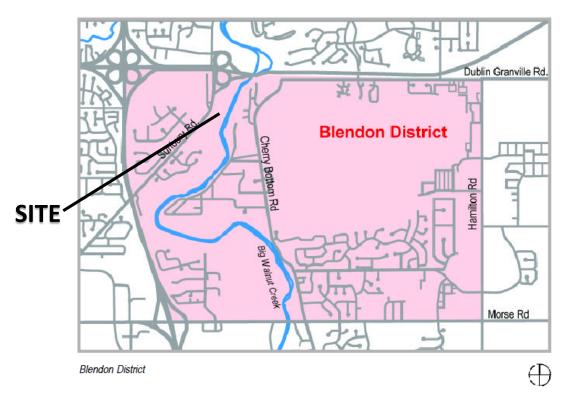


Z18-051 5850 Sunbury Road Approximately 6.3 acres R to L-ARLD

Northland Plan Volume II (2002) - "Blendon District"

Blendon District

This district is almost completely annexed and zoned in the city of Columbus. The district stretches from Hamilton Road to I-270 (east to west), and SR-161 to Morse Road (north to south). The predominant landuses are the Blendon Woods Metro Park, Hap Cremean Water Plant (Columbus), detached single-family subdivisions, some condominium and apartment units, and burgeoning commercial uses along Hamilton Road. Additional roadways in this district include Sunbury and Broadview roads.



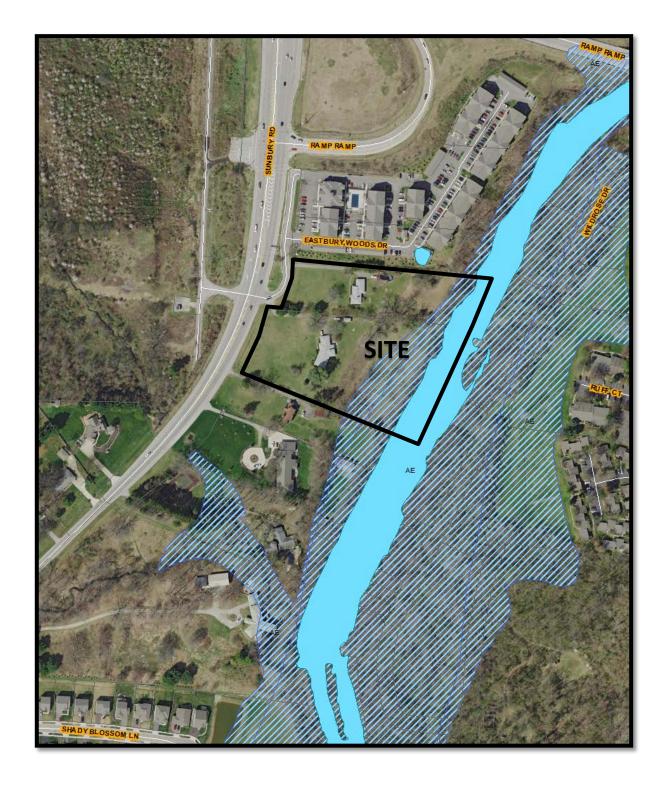
It is the recommendation of Northland Plan - Volume II that:

- Future redevelopment or rezoning of parcels currently zoned in Columbus adhere to the Northland Development Standards
- Future development of the prime opportunity site at the southeast corner of SR-161 and I-270 take into consideration views from the freeway and buffer the residential areas to the south. Recreation and Parks consideration of this site for future recreation purposes is encouraged, however it is acknowledged that the site currently is zoned CPD, commercial planned development.
- Infill development that is compatible with surrounding land-uses be encouraged.
- Adequate buffering of any development adjacent to the Blendon Woods Metro Park be provided in consultation with Metro Parks.

Z18-051 5850 Sunbury Road Approximately 6.3 acres R to L-ARLD



Z18-051 5850 Sunbury Road Approximately 6.3 acres R to L-ARLD



Z18-051 5850 Sunbury Road Approximately 6.3 acres R to L-ARLD



Northland Community Council Development Committee

Report

September 26, 2018 6:30 PM Franklin County Job and Family Services (Use south entrance) 1721 Northland Park Avenue (43229)

Meeting Called to Order:

6:30 pm

by chair Dave Paul

Members represented:

Voting: (16): Albany Park (APHA), Asherton Grove (AGCA), Blendon Chase (BCCA), Clinton Estates (CECA), Cooper Woods (CWCA), Devonshire (DCA), Forest Park (FPCA), Friendship Village (FVRA), Karmel Woodward Park (KWPCA), Northland Alliance (NA), Northland Area Business Association (NABA), Preston Commons (PCHA), Salem (SCA), Sharon Woods (SWCA), Village at Preston Woods (VPW), Woodstream East (WECA).

Case #2: Application #Z18-051/CV18-067 (Rezone 6.3 AC± from R/pending annexation

to L-ARLD for a new 84-unit multi-family development @ ±13.3 du/acre; concurrent Council variance from §3333.255 to reduce perimeter yard on N property line from 25 feet to 0 feet and from §3312.27 to reduce parking setback on W property line abutting Sunbury Road to 10 feet) Jill Tangeman/Vorys and Joe Thomas/Metro Development representing

Metro Development LLC 5850 Sunbury Road, 43230 (110-000698/110-000886)

- Z18-051: The Committee approved (13-3) a motion (by NABA, second by SCA) to RECOMMEND APPROVAL of the rezoning application.
- CV18-067: The Committee approved (16-0) a motion (by PCA, second by APHA) to:
 - RECOMMEND APPROVAL of the variance requested from §3333.255; and to:
 - RECOMMEND DISAPPROVAL of the variance requested from §3312.27.

ORD # 0041-2018; Z18-051; Page 11 of 11



DEPARTMENT OF BUILDING AND ZONING SERVICES

REZONING APPLICATION

Department of Building & Zoning Services

Scott Messer, Director 757 Carolyn Avenue, Columbus, Ohio 43224-3218 Phone: 614-645-7433 www.columbus.gov

PROJECT DISCLOSURE STATEMENT

Parties having a 5% or more interest in the project that is the subject of this application	ation.
THIS PAGE MUST BE FILLED OUT COMPLETELY AND NOTARIZED.	Do not indicate 'NONE' in the space provided.

	APPLICATION # 218-051
STATE OF OHIO COUNTY OF FRANKLIN	
Being first duly cautioned and sworn (NAM of (COMPLETE ADDRESS) 52 East Gay deposes and states that (he/she) is the APPI following is a list of all persons, other partn is the subject of this application in the follows.	LICANT, AGENT or DULY AUTHORIZED ATTORNEY FOR SAME and the nerships, corporations or entities having a 5% or more interest in the project which
	Name of business or individual Business or individual's address Address of corporate headquarters City, State, Zip Number of Columbus based employees Contact name and number
1. Metro Development LLC 470 Olde Worthington Road Westerville, OH 43082 0 Columbus Employees c/o Joe Thomas Jr. / #614-540-2400	2.
3.	4.
Check here if listing addition	nal parties on a separate page.
SIGNATURE OF AFFIANT Subscribed to me in my presence and before SIGNATURE OF NOTARY PUBLIC	re me this 27th day of August, in the year 2018 Michille L. Parmenter
My Commission Expires:	11111111111111111111111111111111111111
This Project Dis	sclosure Statement expires six months of the date of the date of Michelle L. PARMENTER Michelle L. PARMENTER Notary Public, State of Ohio My Commission Expires 10-16-2022

PLEASE NOTE: incomplete information will result in the rejection of the set o