
+9:4X=

Final Building Elevations Received 8.21.20 Sheet N 0 fi N Z20-018

Conceptual Elevations Exhibit B



EXISTING BUILDING - SIMILAR ELEVATION PROPOSED

Michael Shownon 8-21-20



tigiyX=

STAFF REPORT DEVELOPMENT COMMISSION ZONING MEETING CITY OF COLUMBUS, OHIO JULY 9, 2020

3. APPLICATION: Z20-018

Location: 3101 AGLER RD. (43218), being 17.82± acres located on the

south side of Agler Road between Sunbury Road and North Cassady Avenue (010-108654 & 6 others; Northeast Area

Commission).

Existing Zoning: R, Rural, R-1, Residential, C-3, Commercial, L-C-5, Limited

Commercial, and P-1, Private Parking Districts.

Request: L-M, Limited Manufacturing District (H-35). **Proposed Use:** Warehouse, distribution, and office uses.

Applicant(s): Agler Joint Venture, LLC; c/o Michael Shannon, Atty.; 8000

Walton Parkway, Suite 260; New Albany, OH 43054.

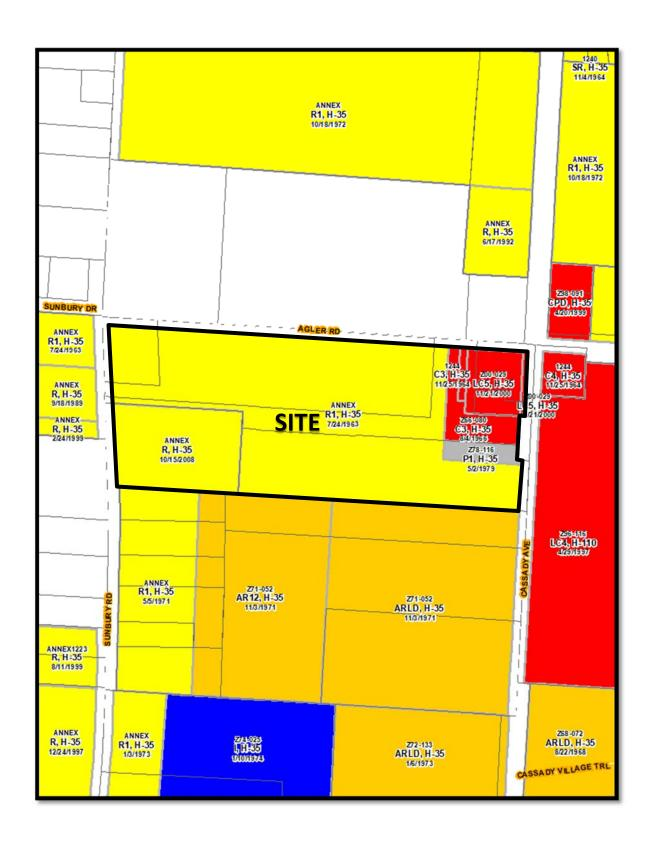
BACKGROUND:

- The site consists of seven undeveloped parcels in the R, Rural, R-1, Residential, C-3, Commercial, L-C-5, Limited Commercial, and P-1, Private Parking districts. The applicant is requesting the L-M, Limited Manufacturing District to permit less objectionable manufacturing uses.
- North of the site is a self-storage facility and automotive garage in the CS, Community Service District, and undeveloped land in the R, Rural District all in Mifflin Township. South of the site is a single-unit dwelling in the R-1, Residential District and undeveloped land in the AR-12, and ARLD, Apartment Residential district. East of the site is a religious facility in the L-C-4, Limited Commercial District. West of the site is a single-unit dwelling and undeveloped land in the R, Rural District.
- The site is within the planning boundaries of the *Northeast Area Plan* (2007), which recommends mixed-use neighborhood center land uses and the "Agler Cassady Mixed-Use Center." Although the proposed warehouse and distribution uses are inconsistent with this recommendation, Planning Division staff views the proposed use as being potentially supportable with revisions to the site design that improves how the corner is addressed. Staff has requested that the applicant work with the Northeast Area Commission in advance of staff making a determination, as the Area Plan was developed jointly with the Commission.
- The site is located within the boundaries of the Northeast Area Commission, whose recommendation has not been received at the time this report was written.
- The limitation text establishes use restrictions and supplemental development standards that address building and parking setbacks, traffic access, and open space. Additionally, the limitation text contains commitments to develop the site in accordance with the

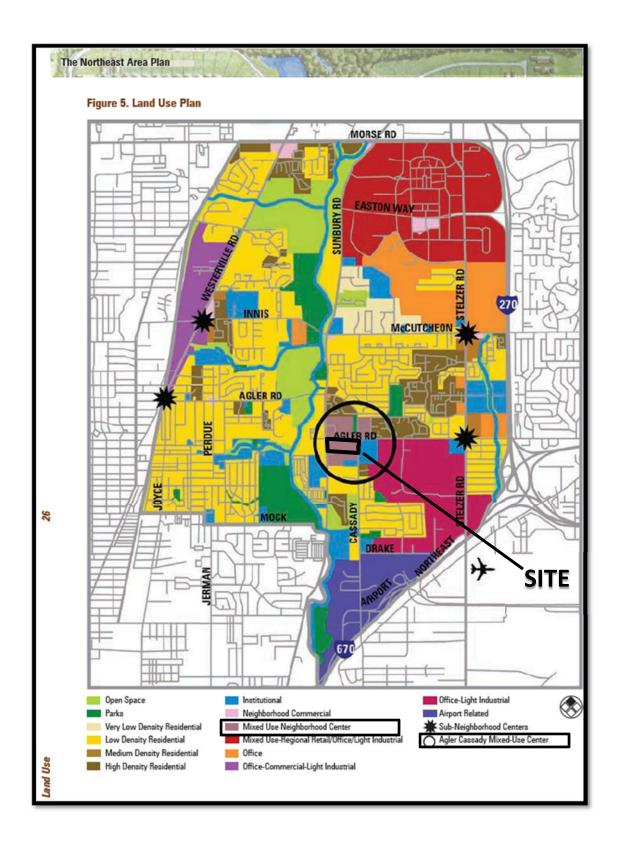
- submitted site plan and building elevations.
- The Columbus Multimodal Thoroughfare Plan identifies this portion of Agler Road as a Suburban Community Connector requiring 80 feet of right-of-way, this portion of North Cassady Avenue as Suburban Community Connector requiring 100 feet of right-of-way, and this portion of Tussing Road as a Suburban Community Connector requiring 100 feet of right-of-way.

<u>CITY DEPARTMENTS' RECOMMENDATION:</u> Disapproval.

The proposed L-M, Limited Manufacturing District will permit a warehouse, distribution and office development. The limitation text establishes use restrictions and supplemental development standards that address building and parking setbacks, traffic access, and open space. Additionally, the limitation text contains commitments to develop the site in accordance with the submitted site plan and building elevations. Although the proposed uses are inconsistent with *Northeast Area Plan*, Planning Division staff views the proposed use as being potentially supportable with revisions to the site design that improves how the corner is addressed. Input from the Northeast Area Commission has been requested by the Planning Division staff before they can provide their full recommendation. Since the Northeast Area Commission has not been meeting during the COVID-19 pandemic, staff is unable to recommend approval until further information is provided by the Commission and the applicant. The City Departments' recommendation will be updated to approval if the applicant revises the site design to the satisfaction of the Planning Division.



Z20-018 3101 Agler Rd. Approximately 17.82 acres R, R-1, C-3, L-C-5 & P-1 to L-M



Z20-018 3101 Agler Rd. Approximately 17.82 acres R, R-1, C-3, L-C-5 & P-1 to L-M



Z20-018 3101 Agler Rd. Approximately 17.82 acres R, R-1, C-3, L-C-5 & P-1 to L-M

Dietrich, Timothy E.

From: Michael Shannon <mike@uhlawfirm.com>
Sent: Friday, August 28, 2020 10:28 AM

To: Dietrich, Timothy E.

Cc: cbradley9@hotmail.com; FED ONE DUBLIN, LLC (amyhuffman@rrohio.com); Bob

Biondi; Eric Zartman

Subject: [EXTERNAL] Re: Last Night's Meeting of Northeast Area Commission

Thanks Tim. They voted 4-3 in disapproval because I refused to condition approval on no truck traffic on Cassady. I sill want to go to Council. Mike

Get Outlook for iOS

From: Dietrich, Timothy E. <TEDietrich@columbus.gov>

Sent: Friday, August 28, 2020 9:26:13 AM **To:** Michael Shannon <mike@uhlawfirm.com>

Subject: RE: Last Night's Meeting of Northeast Area Commission

Good Morning Michael,

Just double checking that you would like this ordinance to be submitted for today's 12pm deadline. I also wanted to double check that the Area Commission vote of 4-3 for disapproval is correct?

Sincerely,

Tim Dietrich - Planner II

Zoning/Council Activities Section
Phone: 614-645-6665
Michael B. Coleman Government Center
111 N. Front St. Columbus, OH 43215
Track the status of your application at http://portal.columbus.gov/permits





Rezoning Application

111 North Front Street, Columbus, Ohio 43215
Phone: 614-645-4522 • www.columbus.gov • zoninginfo@columbus.gov

PROJECT DISCLOSURE STATEMENT

All parties having a 5% or more interest in the project that is the subject of this application should be listed.

THIS PAGE MUST BE FILLED OUT COMPLETELY AND NOTARIZED. Do not indicate 'NONE' in the space provided

THIS FAGE MUST BE FILLED OUT COMPLETELY	AND NOTARIZED. Do not indicate 'NONE' in the space provided.
	APPLICATION #: Z20-018
STATE OF OHIO COUNTY OF FRANKLIN	
Being first duly cautioned and sworn (NAME) <u>Eric Zartmator</u> of (COMPLETE ADDRESS) <u>8000 Walton Parkway, Suideposes</u> and states that (he/she) is the APPLICANT, AGEN following is a list of all persons, other partnerships, corporate is the subject of this application in the following format:	
	Name of business or individual (include contact name and number) Business or individual's address; City, State Zip Code Number of Columbus based emloyees (Limited to 3 lines per box)
1.	2.
Agler Joint Venture LLC	SV, Inc.
8400 Industrial Parkway	4777 Aberdeen Avenue
Plain City, OH 43064	Dublin, OH 43016
3.	4.
Check here if listing additional parties on a se	parate page.
SIGNATURE OF AFFIANT An in the second secon	Last -
Subscribed to me in my presence and before me this	st day of August, in the year 2020
SIGNATURE OF NOTARY PUBLIC	an I. Mulle
My Commission Expires:	N/A
This Project Disclosure Statement Notary Seal Here	nt expires six months of protein notarizations. UNDERHILL ATTORNEY AT LAW Notary Public, State of Ohio My Commission Has No Expiration Section 147.03 R.C.