STAFF REPORT DEVELOPMENT COMMISSION ZONING MEETING CITY OF COLUMBUS, OHIO JUNE 10, 2021

6. APPLICATION: Z21-022

Location: 4701 BEECHWOOD DR. (43230), being 3.22± acres located on

the west side of Cherry Bottom Road, 140± feet north of Ingleside Drive (110-00376 & 9 others; Northland Community

Council).

Existing Zoning: R, Rural District.

Request: AR-1, Apartment Residential District (H-35).

Proposed Use: Multi-unit residential development.

Applicant(s): Magnolia Trace, LLC; c/o David Hodge, Atty.; Underhill &

Hodge; 8000 Walton Parkway, Suite 260; New Albany, OH

43054.

Property Owner(s): Floyd and Jacqueline Blackburn, et al; 4701 Beechwood Drive;

Columbus, OH 43230.

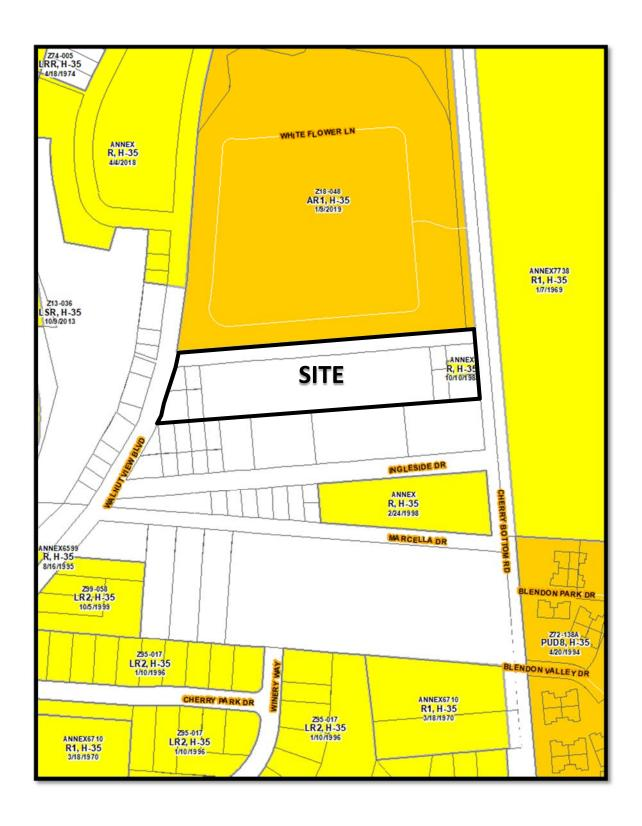
Planner: Tim Dietrich; 614-645-6665; tedietrich@columbus.gov

BACKGROUND:

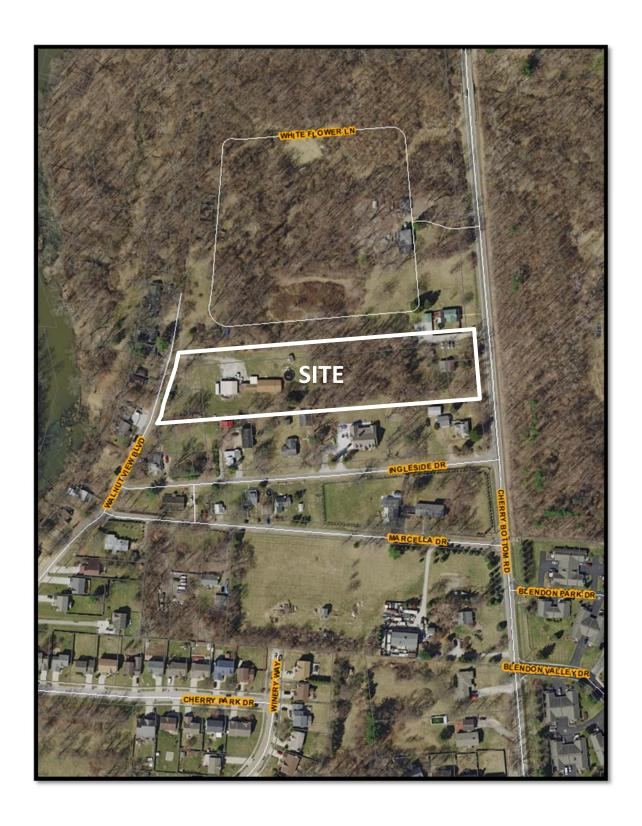
- The site consists of one parcel in the R, Rural District and nine other parcels currently undergoing annexation into the City of Columbus from Franklin County. The requested AR-1, Apartment Residential District will permit a multi-unit residential district containing up to 72 apartments units. The development is an extension of the existing multi-unit residential development north of the site.
- North of the site is a multi-unit residential development in the AR-1, Apartment Residential District. South and west of the site are single-unit dwellings in the R-8, Restricted Urban Residential District in Blendon Township. East of the site is parkland in the R-1, Residential District.
- Concurrent CV21-033 has been filed and includes variances to the minimum number of dwellings units, parking lot screening, maneuvering, parking space, building setback, lot size, lot coverage, perimeter yard, side yards, rear yard, and a parking space reduction. That request will be heard by City Council and will not be considered at this Development Commission meeting.
- o The site is within the planning boundaries of the *Northland Plan Volume II* (2002), which recommends "Blendon District" land uses at this location.
- The site is located within the boundaries of the Northland Community Council whose recommendation is for approval.
- The Columbus Multimodal Thoroughfare Plan identifies Cherry Bottom Road as a Suburban Community Connector requiring 100 feet of right-of-way.

CITY DEPARTMENTS' RECOMMENDATION: Approval.

The requested AR-1, Apartment Residential District will permit a multi-unit residential development, an extension of the existing development to the north. The proposed use is consistent with the *Northland Plan Volume II*, which encourages infill development be compatible with surrounding land uses, includes connectivity to the development north of the site, includes buffering from adjacent single-unit dwellings, and is compatible with the surrounding zoning and development pattern. Planning Division Staff does request additional information on proposed Big Walnut Trail connections to the site.



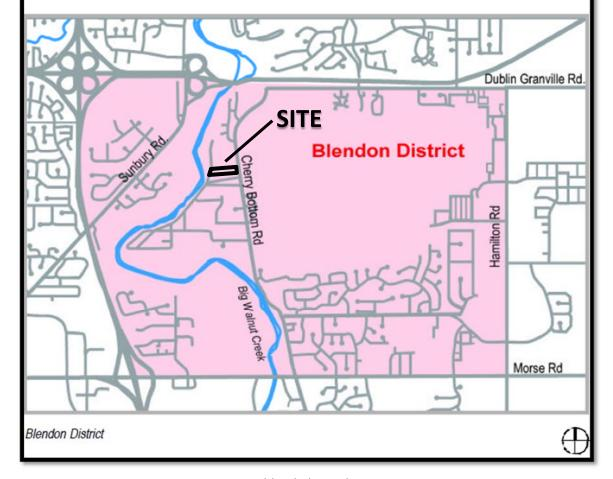
Z21-022 4701 Beechwood Dr. Approximately 3.25 acres R to AR-1



Z21-022 4701 Beechwood Dr. Approximately 3.25 acres R to AR-1

Blendon District

This district is almost completely annexed and zoned in the city of Columbus. The district stretches from Hamilton Road to I-270 (east to west), and SR-161 to Morse Road (north to south). The predominant landuses are the Blendon Woods Metro Park, Hap Cremean Water Plant (Columbus), detached single-family subdivisions, some condominium and apartment units, and burgeoning commercial uses along Hamilton Road. Additional roadways in this district include Sunbury and Broadview roads.



Northland Plan Volume II

Z21-022 4701 Beechwood Dr. Approximately 3.25 acres R to AR-1

Meeting Called to Order:

6:35 pm

by chair Dave Paul

Members represented:

Voting: (13): Albany Park (APHA), Blendon Chase (BCCA), Cooperwoods (CWCA), Elevate Northland (EN), Forest Park (FPCA), Lee/Ulry (LUCA), Little Turtle (LTCA), Maize Morse (MMTACA), Northland Alliance (NA), Preston Commons (PCHA), Rolling Ridge (RRSHA), Salem (SCA), Westerwoods (WRA).

Case #1

Application #GC21-009 (Graphics variances for a 14.2 AC± parcel zoned CPD; in Subarea H1: from §3377.10 (B) to permit both wall and ground signs to address the same street and from §3372.806 (D) and (E) Regional Commercial Overlay requirements to permit ground signs to match others in the Hamilton Quarter district to the north; in Subarea H2: from §3377.10 (B) to permit both wall and ground signs to address the same street, from §3370.20 (E) to allow use of a ground sign and side and rear wall signs, from §3377.24(A), (B) and (D) to increase graphic area of wall signs and canopy, from §3372.806 (D) and (E) Regional Commercial Overlay requirements to permit ground signs to match others in the Hamilton Quarter district to the north, and from 3377.18 (A) and (A)(1) pertaining to on-premises projecting signs. Consideration of variances requested in Subarea H1 postponed from March 2021; reconsideration of variances pertaining to Subarea H2 supported in March 2021 but subsequently modified.)

Charlie Fraas, CASTO *representing* Hamilton Crossing LLC 6229 Dublin Granville Rd., 43054 (PID 545-251414)

- The Committee approved (9-3 w/1 abstention) a motion (by APHA, second by LTCA) to **RECOMMEND APPROVAL** of the application, including amendments and additions reflected in documentation compiled on April 23 and shared with the chair by email on 4/27.
- Case #2 Application #Z21-022/CV21-033 (Rezone 10 parcels zoned Blendon R-8 and Columbus R-Rural to create a 3.22 AC± AR-1 district to permit expansion of the existing Magnolia Trace Phase I development to the immediate north, with 72 new multifamily residential dwelling units (~22.36 du/AC) as Magnolia Trace Phase II; concurrent Council variances pertaining to parking, screening, maneuverability and perimeter, and to reduce building setback from Cherry Bottom Road.)

 David Hodge/Underhill and Hodge LLC representing

 Magnolia Trace LLC

 4701 Beechwood Dr., 43230 (PID 110-000376 et seq)
 - The Committee approved (12-0 w/1 abstention) a motion (by LTCA, second by LUCA) to **RECOMMEND APPROVAL** of the application.



DEPARTMENT OF BUILDING AND ZONING SERVICES

Rezoning Application

111 N Front Street, Columbus, Ohio 43215 Phone: 614-645-4522 • ZoningInfo@columbus.gov • www.columbus.gov/bzs

PROJECT DISCLOSURE STATEMENT		APPLICATION #:	Z21-022
Parties having a 5% or more interest in the project that is the subject of this application.			
THIS PAGE MUST BE FILLED OUT COMPLETELY AND NOTARIZED. Do not indicate 'NONE' in the space provided.			
STATE OF OHIO COUNTY OF FRANKLIN			
Being first duly cautioned and sworn (NAME)			
of (COMPLETE ADDRESS) 8000 Walton Parkway, Suite 260, New Albany, Ohio 43054			
deposes and states that (he/she) is the APPLICANT, AGENT, OR DULY AUTHORIZED ATTORNEY FOR SAME and the following is			
a list of all persons, other partnerships, corporations or entities having a 5% or more interest in the project which is the subject of this			
application in the following format:			
Name of Business or individual (including contact name and number)			
Business or individual's address; City, State, Zip Code			
Number of Columbus-based employees			
(Limited to 3 lines per box)			
1.	2.		
Magnolia Trace LLC			
470 Olde Worthington Road			
Westerville, Ohio 43082			
3.	4.		
	17.		
Check here if listing additional parties on a separate page.			

Sworn to before me and signed in my presence this 23

day of_

Notary Seal Here

pbb 5/20

SIGNATURE OF NOTARY PUBLIC

My Commission Expires

AARON L. UNDERHILL ATTORNEY AT LAW Notary Public, State of Ohio Commission Has No Expiration

This Project Disclosure Statement expires six (6) months after date of notarization.